


# Division of Water Resources Budget and Policy Updates NCBIWA Fall Meeting

November 16, 2023 *Kevin Hart, Division of Water Resources* 



## Budget and Policy Updates



- Navigation
- Nourishment
- Rules
- 2023-24 General Assembly Session updates



Any navigation project that involves channels/waterways in state coastal waters or waters of the state located within lakes



#### **Dredging Cost-Share**

- 75% State / 25% Local
- Tier 1 DOT maintained 100% State
- Tier Designation Department of Commerce annual ranking of economic well-being

#### Sources of Revenue

- 50% of each 1 year and 3-year boat certificate fee
- \$10 of each new or transfer of boat title fee
- 1% of the fuel excise tax on motor fuel
- General Assembly Plus-Ups



#### Project Types:

## Federal Projects

- Funding provided to USACE under a Memorandum of Agreement (MOA)
- There are 24 Federally authorized navigation projects in North Carolina, 22 shallow draft projects (<16 feet depth) and 2 deep draft projects (>16 feet depth)
- Match requirement is 75% State/25% non-State
- Funds provided prior to the work being started.

### Non-Federal Projects

- State Funds used as match are from Shallow Draft Navigation Channel Dredging and Aquatic Weed Fund
- Dredging of non-federally authorized navigation channels/waterways
- Municipalities provide match under grant contracts. Funds distributed to the grantee on a reimbursement basis from the Fund.

## Federal Projects

- ➤ MOA signed November 14, 2013 between Corps & NCDENR (NCDEQ)
  - Allows State and Local Governments to contribute funds to the Corps for maintenance dredging of SDNCs (\$4.0M annual cap, 4 year expiration)
- ➤In 2013, the NCGA established the "Shallow Draft Navigation Channel Dredging and Lake Maintenance Fund" (SL 2013-360) as the State funding stream in support of the MOA.
- ➤ In 2016, § 143-215.73F. "Shallow Draft Navigation Channel Dredging and Aquatic Weed Fund"
- ➤On July 16, 2016 Amendment to MOA finalized
  - Annual cap is \$12 million (Federal FY)
  - Up to \$140 million over term of MOA
  - Agreement ends in 2026



## Long Term MOA for Maintenance Dredging of Federally Authorized Shallow Draft Navigation Channels in NC

#### Contributions using Long-Term MOA:

- FY 2019-2020 \$6,521,022 (5/3/2023)
- FY 2021-2022 \$5,539,708 (5/3/2023)
- FY 2022-2023 \$1,945,500 (5/3/2023)\*
  - Miss Katie/ARPA/IJA
- FY 2023-2024 \$7,390,000 (11/13/2023)
- Federal Channels Include
  - Cape Lookout Bight
  - Lockwood Folly Inlet
  - Carolina Beach Inlet
  - Hatteras Inlet
  - Bogue Inlet
  - Bulkhead Channel

Department of Environmental Quality



- Shallow Draft Navigation Channel Dredging and Aquatic Weed Fund
- Revenues FY 23-24 **\$7,768,831** (as of 10/31/2023)
  - \$ 2,540,235 Fees from NCWRC Fund (boat tax)
  - \$4,748,555 Fees from fuel excise tax
  - \$0.00 NCGA session directed plus up's
  - \$ 480,041 Matching funds for Corps maintenance work
- Outstanding Grant Balance (FY22-23): \$37,960,544.35 (10/31/2023)
- Expenditures FY23-24: **\$9,338,401.18** (10/31/2023)
- Funds available for award: \$78,064,000.36 (10/31/2023)
  - \$23M in grants being discussed/executed at this time.

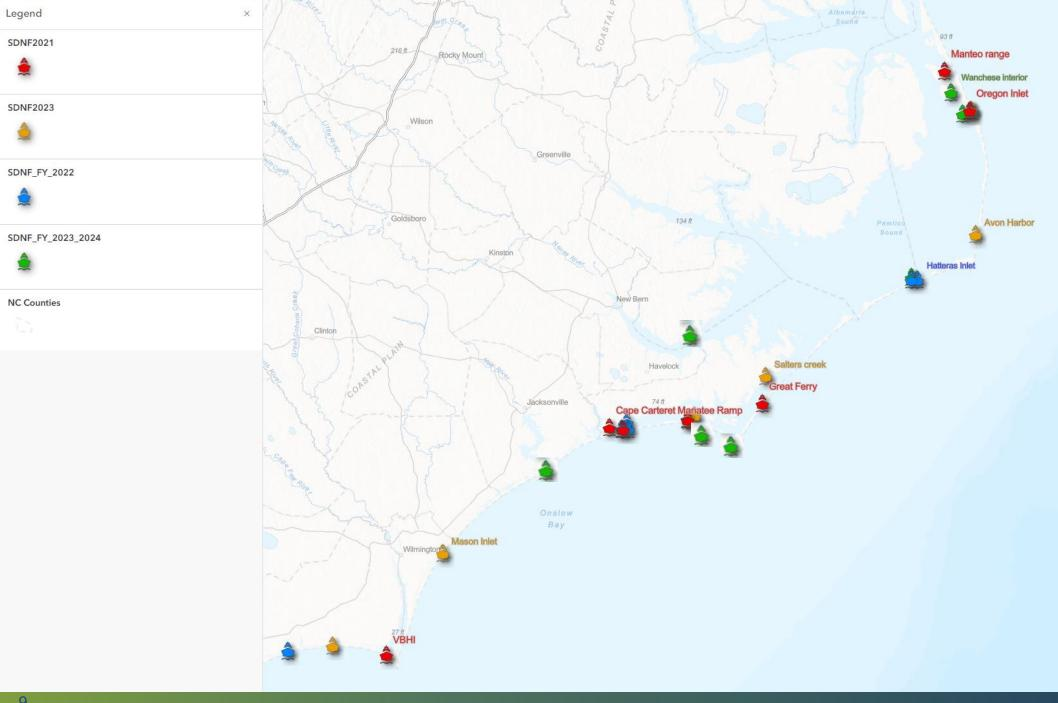




## SDNF payment history State funds only

State FY	YTD payments <sup>1,2</sup>	Notes
16/17	\$8,527,153.61	
17/18	\$7,021,604.96	
18/19	\$13,461,251.71	
19/20	\$14,050,546.98	\$15M dredge
20/21	\$14,444,863.63	
21/22	\$8,065,065.90	
22/23	\$15,516,317.20	
Total	\$81,086,803.99	
<sup>1</sup> Includes federal projects		
<sup>2</sup> Doesn't include Aquatic weed or salaries		









## Non-Federal Projects

- State financial support to various local government at the following locations:
  - Pine Knoll Shores Channels (Carteret County), multiple projects
  - Topsail Inlet (Pender County)
  - New River Inlet (Onslow County), multiple projects
  - Atlantic Beach Channels (Carteret County), multiple projects
  - Pelletier Creek (Carteret County)
  - Sunset Beach (Brunswick County)
  - Mason Inlet (New Hanover County), multiple projects
  - Spooner's Creek (Carteret County), multiple projects
  - Wainwright Slough (Carteret County)
  - Lake Lure (Rutherford County)
  - Whittaker Creek (Pamlico County)
  - Mason Inlet (New Hanover)
  - Oregon Inlet (Dare County)



## Dredged Material Management Plan

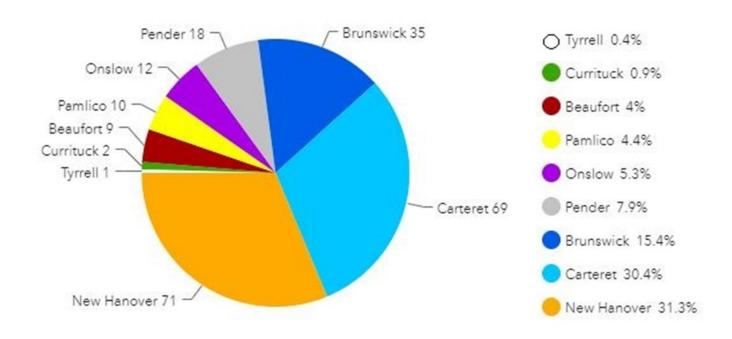
- Plan for remaining funds (\$1,648,032.32) to be used to assess DMPF in a Planning Assistance to States partnership with USACE.
- Session Law 2019-241: funds allocated to coastal beach and dredging needs assessment may be used for a dredge material management plan to assess any nonfederal disposal area for dredged material in the State.



## PAS Study Facility Results

#### - Identified 227 waterfront facilities

- Responses from 206 facilities (91% response rate)
- 62% of the marine facilities located in 2 Counties (Carteret, New Hanover)
- 77.5% of the marine facilities located in 3 Counties (Brunswick, Carteret, New Hanover)







### Non-Federal DMPF Sites

#### -26 Existing Non-federal Placement Sites

- Extend across 35 individual parcels
  - 12 parcels owned by the State of North Carolina
  - 22 parcels are privately owned
    - 13 parcels are available for use
    - 5 parcels are not for public use
  - 1 federally owned parcel (MOTSU)
  - Located in 7 counties

County	# of Sites	Site Locations
Brunswick	3	Southport, Bald Head Island
Carteret	4	Bogue Sound, Brandt Island, Marsh Island, Harlowe Creek
New Hanover	9	Fort Fisher, Carolina Beach Inlet, Masonboro Channel, Shinn Creek, Motts Channel, Mason's Inlet, Nixon Channel
Onslow	6	Surf City, Sneads Ferry, New River, Bear Inlet
Pamlico	1	Whittaker Creek
Pender	3	Howards Creek, Topsail Creek, Surf City
Tyrrell	1	Alligator River





## PAS Study Phase 2

 Goal (Phase 2): Assess the 20-year dredged material capacity needs and identify general environmental concerns associated with upland placement

#### Project Tasks

- Assess 20-year dredged material placement needs for 206 identified marine facilities
- Identify Counties which have the greatest placement need
- Map 70 to 75 potential non-federal placement sites not being utilized
- Outline general environmental requirements associated with dredge material placement (Material composition; Jurisdictional wetlands; Vegetation removal/management; Spillway and cribbing design/construction; Recommended facility size; Beneficial use of dredged material; Permitting requirements
- Cost Share has been signed and payment has been made.
  - \$112,000 total
- 48 letters.
  - 14 replies, 10 yes, 2 no and 2 undecided



## Coastal Storm Damage Mitigation

- § 143-215.73M. Coastal Storm Damage Mitigation Fund- Special revenue fund.
- (b) Uses of the Fund. Costs associated with beach nourishment, artificial dunes, and other projects to mitigate or remediate coastal storm damage to the ocean beaches and dune systems of the State.
- CSDM Funds: \$5 Million Carteret County (Bogue Banks)
- CSDM Funds \$18.5 M (Bogue Banks & Oak Island)
- HFDR Funds \$351,805 to coastal communities for surveys
- HFDR Funds \$133,500 for Dredge Material Management Plan
- HFDR Funds \$1.6 M to North Topsail, Surf City, Topsail Beach
- HFDR Funds \$11.5 M for CSDM projects in 10 coastal communities
- CSDM Funds- \$40M for CSDM projects in 9 coastal communities

Total to date: \$80,484,111



#### CSDM S.L. 2023-134

- Allocated \$20M for CSDM
  - \$10M for FY 23-24
  - \$10M for FY 24-25
- Follow CSDM guidelines and 15A NCAC 01T .0300
  - At least \$1 State:\$1 non-State
- Date TBD





- "Rules. The Department shall adopt rules to implement the grant programs authorized under subsection (b1) of this section."
  - Temp and Permanent
  - No Rule Review Committee review
  - No fiscal note
- Formalizing guidelines into rule.
- Temp Rules in affect Feb 2023
  - No public Comments
- Permanent Rules process starting
  - Public Hearing December 6, 2023
    - WARO
    - https://www.deq.nc.gov/permits-regulations/rules-regulations/proposed-main/proposed-rules

#### S.L. 2022-74

15A NCAC 01T .0100-.0308

#### SDNF

- Removes language exempting USACE projects
  - Non-federal
    - Tax form
    - Signed invoice
  - Outlines procedures for federal projects.
    - Local funds received
    - Map
    - USACE estimate
    - Letter requesting the funds
      - Timeline
      - Existing conditions
      - Disposal area

- CSDM
  - Proposed same as temporary rules
- Comment Period
  - 11/2/2023-1/2/2024



#### S.L. 2023-134

- No cost share directed grants
  - Lake Gaston \$600,000 over FY 23-25
  - Lake Tabor \$50,000
  - Walden Pond \$700,000
  - Town of Robbins \$548,000



### S.L. 2023-134

#### WRDG Capital Projects

Project	FY 2023-2024	FY 2024-2025
Cape Fear River Basin Flood Mitigation	\$1,500,000.00	
Carolina Beach CSDM	\$911,667.00	
Dan River Regional Water Supply	\$107,667.00	
Holden Beach CSDR	\$750,000.00	
EQIP	\$2,000,000.00	\$2,000,000.00
Ocean Isle CSDM	\$27,784.00	
Planning Assistance	\$5,387.00	
State and Local	\$3,000,000.00	\$3,000,000.00
	\$8,302,505.00	\$5,000,000.00



### S.L. 2021-180

FY 21-22 and FY 22-23

Name of Project		FY 2021-2022	FY 2022-2023
(1)	Princeville Flood Damage Reduction	\$5,197,500	\$5,197,500
(2)	Carolina Beach CSDM	\$4,750,000	\$1,083,333
(3)	Wilmington Harbor DA Maintenance	\$3,663,642	\$7,334,000
(4)	Kure Beach CSDM	\$4,889,423	\$825,641
(5)	Surf City/North Topsail Beach CSRM	\$14,537,000	\$14,537,000
(6)	Ocean Isle CSDM	\$494,599	\$1,534,615
(7)	WRD Grant Program-State & Local Projects	\$2,750,000	\$1,500,000
(8)	WRD Grant Program-EQIP Projects	\$2,000,000	\$2,750,000
(9)	Manteo Old House Channel, Sec. 204 (65/35)	\$2,700,000	_
(10)	Wrightsville Beach CSDM	\$3,487,500	\$469,471
TOTALS		\$44,469,664	\$35,231,560

• Matches \$220,526,000 in Federal Funds



## S.L. 2023-137 HB600

- 16ft → 18ft max depth including over depth
- Added specific channels
  - Mason Inlet, Rich Inlet, Tubbs Inlet, Southport small boat harbor
    - Still needs to meet other criteria of rules and statute



#### WRDG STATE & LOCAL PROJECTS

50% Match; Jan 1-June 30 (Spring), July 1-Dec 31 (Fall)



- √ Stream Restoration & Stabilization
- ✓ Aquatic Barrier Removals > Dams, Culverts
- ✓ Shoreline Stabilization, Living Shorelines ✓ NRCS-EQIP > On Agricultural Lands

■Water Management

- ✓ Stormwater BMPs: Nature-Based/Green Infrastructure
- ✓ Drainage/Flood Control

■Water-Based Recreation

- √Trails/Greenways along Streams, Rivers & Lakes
- ✓ Boardwalks, Fishing Docks, Piers, Treehouses
  ✓ Land Acquisition & Park Development

- ☐ Feasibility/Engineering Studies

  ✓ Implementation of Eligible Projects Above


  ✓ Small Watershed Assessments, Water Management Studies

Contact: **Amin Davis** Amin.Davis@deq.nc.gov 919-707-9132



## QUESTIONS?

Kevin Hart 919-707-3607 Kevin.hart@deq.nc.gov



Department of Environmental Quality/Division of Water Resources